

Traffic Analysis Report 2019-017 SE 11th Street west of 156th Avenue SE

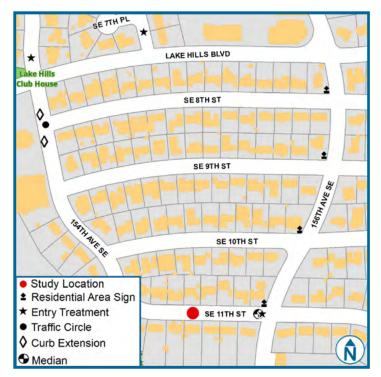


November 2019

The City of Bellevue was recently contacted about a concern with high vehicle speeds on SE 11th Street in your neighborhood.

After conducting a field review and speed and volume studies, we have compiled the data and our recommendations into this Traffic Analysis Report.

Please review the summary of findings and our recommendation on the next pages.



You specifically were concerned about vehicle speeds on SE 11th Street west of 156th Avenue SE.

To address this concern, you suggested the following:

Speed humps on SE 11th Street between 154th Avenue SE and 156th Avenue SE.

Our findings include:

- Based on the recorded speed and volumes on the street, we do not recommend moving forward with physical measures, such as speed humps.
- We recommend you utilize our yard signs or radar dolly to help encourage motorists to respect the speed limit. We encourage you to speak with your neighbors about the included education program recommendations. If you and your neighbors would like to move forward with one of these programs, please contact me at lglas@bellevuewa.gov or at 425-452-2841.

Summary of Findings

Below is a summary of the data we collected on SE 11th Street west of 156th Avenue SE from 9/18/2019 to 9/24/2019



Road Characteristics

SE 11th Street is a residential street approximately 32 ft wide. Residents can park on both sides of the street.



Daily Traffic

The mid-week daily average traffic on SE 11th Street is 231 cars per day. Mid-week average includes data between Tuesday and Thursday for both directions of travel.

FINDINGS: Our guidelines for physical measures apply to streets with average daily traffic volumes of at least 300 vehicles. As such, speed humps—as you requested—would be not be considered.



Speed Study

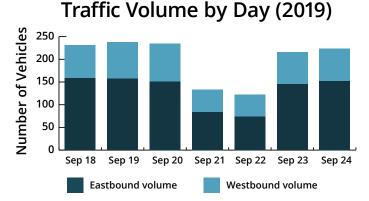
When measuring vehicle speed, we use a metric called the 85th percentile speed. This speed, shown to the right, represents the speed at which 85% of all vehicles recorded are traveling at or below during our speed study.

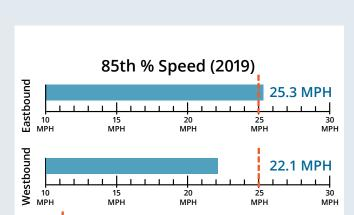
FINDINGS: You requested the installation of speed humps on SE 11th Street. Physical measures such as speed humps are limited to streets where the majority (85%) of motorists are exceeding the posted speed limit by 10 mph. These guidelines were established based on the impact these measures have on emergency response.



Residential Street

SE 11th Street is a low-volume residential street in the Lake Hills neighborhood of Bellevue with a speed limit of 25 mph.





Car speeds on SE 11th Street

Speed Limit

Collision History

A three-year collision study was conducted on SE 11th Street between 154th Avenue SE and 156th Avenue SE.

FINDINGS: There was one reported collision that involved a motorist backing out of his driveway while a motorist was driving eastbound on SE 11th Street.

Summary of Recommendations

Below are our recommendations for SE 11th Street west of 156th Avenue SE based on the field reviews, data collection, and analysis. More detail on these recommendations are outlined in the Residential Traffic Guidebook (BellevueWA.gov/ResidentialTrafficGuidebook). By educating the community and encouraging safe driving, we can begin to change driver behavior and reduce vehicle speeds.





Reduce Excessive Vehicle Speeds



Improve **Pedestrian and Bicycle Safety**

Traffic Safety Yard Signs



This program involves lending communities portable signs that encourage motorists to respect the neighborhood, drive responsibly, and drive 25 mph. The signs are moved by community volunteers from place to place throughout the neighborhood every few days.



Radar Dolly



You can borrow and place a radar dolly on your street for up to two weeks. This unit gives motorists feedback on the speed at which they are driving on a digital reader board, encouraging them to obey the speed limit. Should you like to borrow the radar dolly, please request it by calling 425-452-6457 or sign up on BellevueWA.gov/RadarDolly. Once we receive a request, city staff will contact you to make arrangements for both the drop-off and pick-up of the radar dolly at your home.



Vision Zero



Bellevue's Vision Zero initiative reflects the city's commitment to reduce traffic deaths and serious injury

collisions on city streets to zero by the year 2030. In 2015, the city council passed a resolution providing a framework to achieve this goal. It states "the life, safety and health of residents, employees and visitors to Bellevue is the city council's highest priority."

By participating in one of the recommendations, previous page, you are helping the City of Bellevue in our efforts to make our streets safer for everyone.

More Information

Find out more about these recommendations in our Residential Traffic Guidebook or by visiting the Neighborhood Traffic Safety Services website.

GUIDEBOOK:

BellevueWA.gov/residentialtrafficguidebook

WEBSITE: BellevueWA.gov/NTSS

Contact Information

Neighborhood Traffic Safety Services Transportation Department City of Bellevue 425-452-6457 bellevuentss@bellevuewa.gov BellevueWA.gov/NTSS

Information 정보 情報 सूचना 資料 425-452-6800 సమాచారం Thông Tin معلومات Información Информация اطلاعات

For alternate formats, interpreters, or reasonable accommodation requests please F phone at least 48 hours in advance 425-452-2841 (voice) or email lglas@bellevuewa.gov. For complaints regarding accommodations, contact City of Bellevue ADA/Title VI Administrator at 425-452-6168 (voice). If you are deaf or hard of hearing dial 711. All meetings are wheelchair accessible.